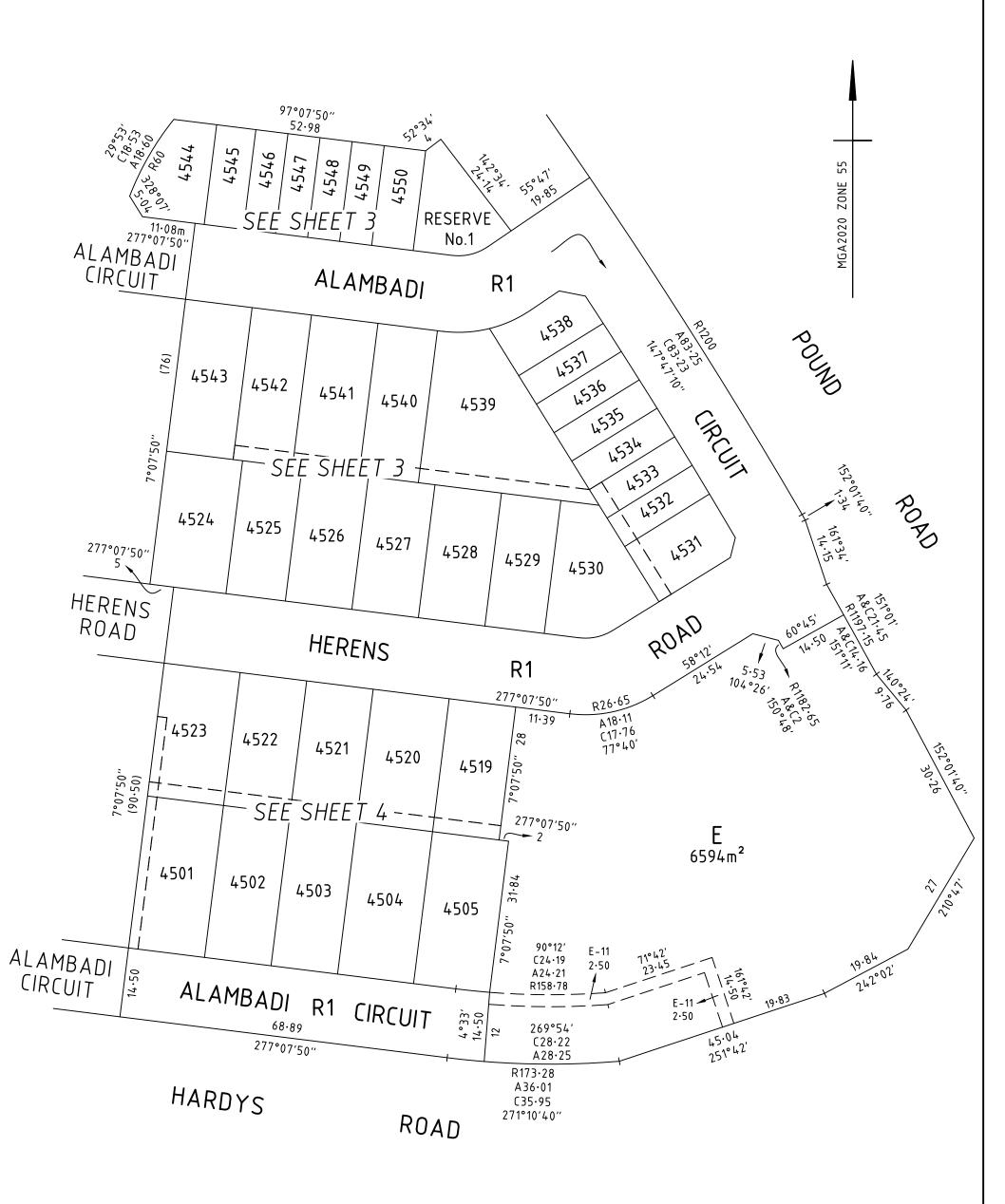
#### PLAN OF SUBDIVISION PS908401V EDITION 1 Council Name: Casey City Council **LOCATION OF LAND** SPEAR Reference Number: S196098T **PARISH: CRANBOURNE TOWNSHIP: SECTION: CROWN PORTION:** 58 (PT) TITLE REFERENCE: VOL. FOL. **LAST PLAN REFERENCE: PS908399D (LOT C) POSTAL ADDRESS:** 1450S POUND ROAD (at time of subdivision) **CLYDE NORTH 3978** MGA CO-ORDINATES: E: 356 590 ZONE: 55 (of approx centre of land N: 5 781 110 **GDA 2020** in plan) **VESTING OF ROADS AND/OR RESERVES NOTATIONS IDENTIFIER** COUNCIL/BODY/PERSON LOTS 1 - 4500 (BOTH INCLUSIVE) AND LOTS 4506 - 4518 (BOTH INCLUSIVE) HAVE BEEN OMITTED FROM THIS PLAN. ROAD R1 **CASEY CITY COUNCIL** FOR RESTRICTION A AFFECTING LOTS 4501 TO 4505 AND 4519 TO 4550 **CASEY CITY COUNCIL RESERVE No.1** (ALL INCLUSIVE) SEE SHEET 5. **OTHER PURPOSE OF PLAN:** TO REMOVE THAT PART OF DRAINAGE EASEMENT CREATED AS E-3 AND E-5 ON PS908399D CONTAINED WITHIN ALAMBADI CIRCUIT ON THIS PLAN. TO REMOVE THAT PART OF SEWERAGE EASEMENT CREATED ON PS902139P **NOTATIONS** AND SHOWN AS E-5 AND E-11 ON PS908399D CONTAINED WITHIN ALAMBADI CIRCUIT ON THIS PLAN. **DEPTH LIMITATION: DOES NOT APPLY GROUNDS FOR REMOVAL OF EASEMENT:** This is a SPEAR plan. AGREEMENT FROM ALL INTERESTED PARTIES **STAGING:** (SECTION 6(1)K SUBDIVISION ACT 1988) This is not a staged subdivision. Planning Permit No. PA21-0174 **SURVEY:** This plan is based on survey. This survey has been connected to permanent marks No(s). 77, 289, 290, 291, DVA69/86 & DVA69/91 in Proclaimed Survey Area No. 71 Estate: Meridian Phase No.: 45 No. of Lots: 37 + Lot E PHASE AREA: 1.861ha **EASEMENT INFORMATION** A - Appurtenant Easement E - Encumbering Easement or Condition in Crown Grant in the Nature of an Easement R - Encumbering Easement (Road) LEGEND: Easement Width Purpose Origin Land Benefited/In Favour Of Reference (Metres) E-1 DRAINAGE SEE DIAG. THIS PLAN **CASEY CITY COUNCIL** E-1, E-2, E-4 **SEWERAGE** SEE DIAG. THIS PLAN SOUTH EAST WATER CORPORATION DRAINAGE SEE DIAG. PS908399D CASEY CITY COUNCIL E-11 **SEWERAGE** 2.5 PS902139P SOUTH EAST WATER CORPORATION SURVEYORS FILE REF: 1801767/45 1801767-45-PS-V3.DWG **ORIGINAL SHEET** SHEET 1 OF 5 SIZE: A3

www.beveridgewilliams.com.au

Digitally signed by: James Arthur Wiggins, Licensed

Surveyor's Plan Version (3), 21/11/2022, SPEAR Ref: S196098T

# PS908401V





1801767/45

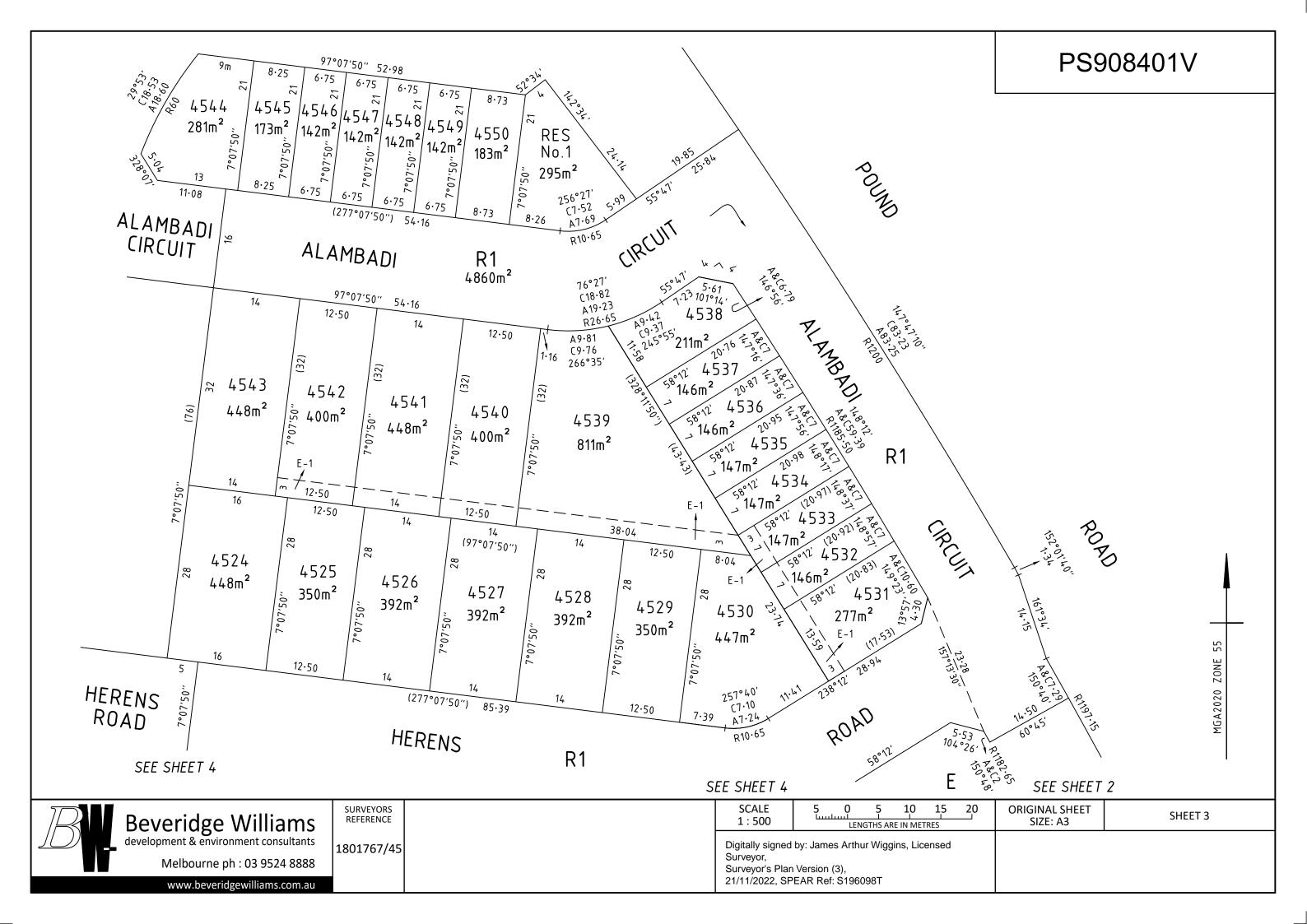
**SURVEYORS REF** 

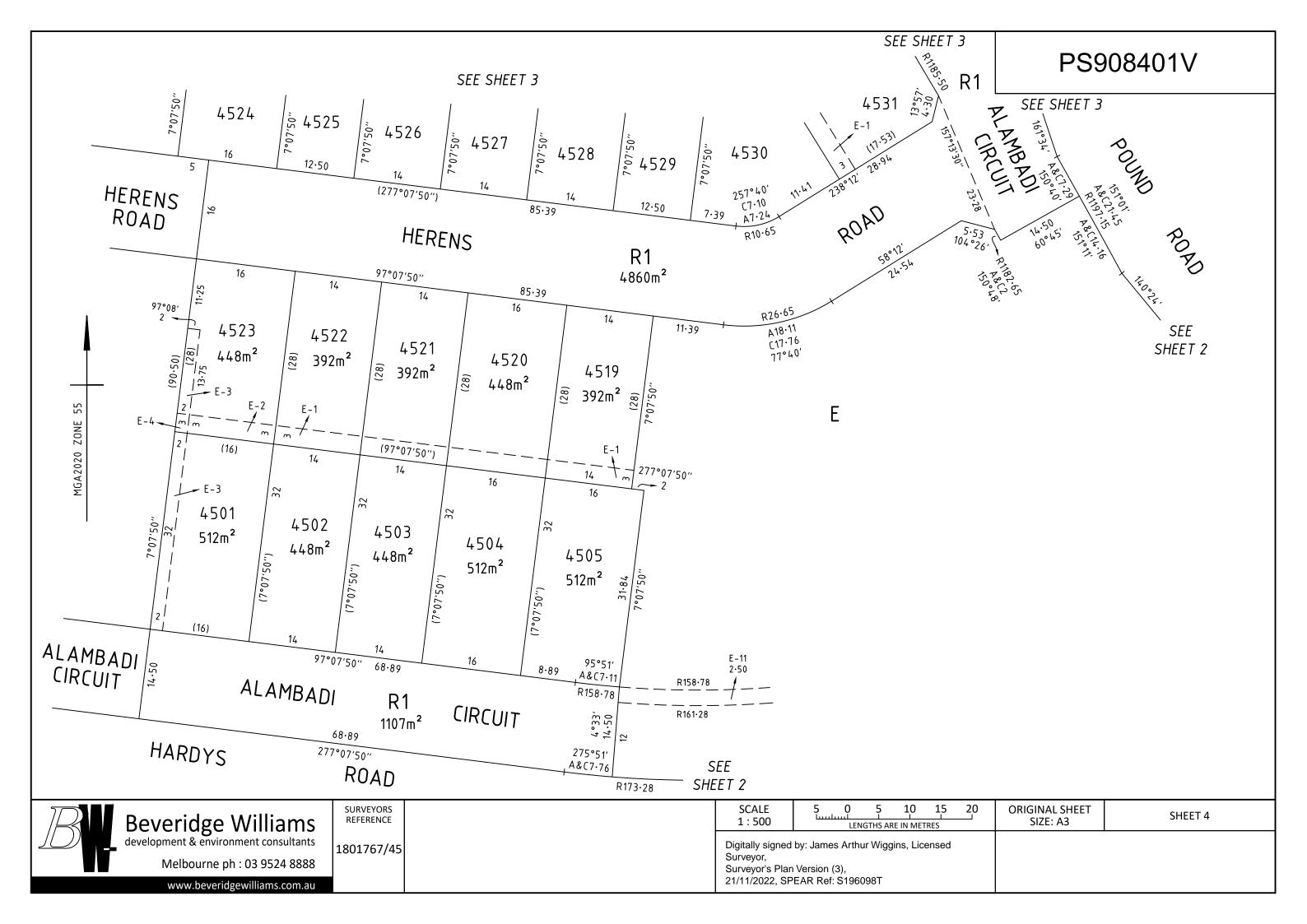
SCALE 1 : 750 7.5 0 7.5 15 22.5 1

ORIGINAL SHEET SIZE: A3

SHEET 2

Digitally signed by: James Arthur Wiggins, Licensed Surveyor, Surveyor's Plan Version (3), 21/11/2022, SPEAR Ref: S196098T





## PS908401V

### CREATION OF RESTRICTION 'A'

THE REGISTERED PROPRIETORS OF THE BURDENED LAND COVENANT WITH THE REGISTERED PROPRIETORS OF THE BENEFITED LAND AS SET OUT IN THE RESTRICTION WITH THE INTENT THAT THE BURDEN OF THE RESTRICTION RUNS WITH AND BINDS THE BURDENED LAND AND THE BENEFIT OF THE RESTRICTION IS ANNEXED TO AND RUNS WITH THE BENEFITED LAND.

LAND TO BE BURDENED: LOTS 4501 TO 4505 AND 4519 TO 4550 (ALL INCLUSIVE)

LAND TO BE BENEFITED: LOTS 4501 TO 4505 AND 4519 TO 4550 (ALL INCLUSIVE)

### DESCRIPTION OF RESTRICTION

THE REGISTERED PROPRIETOR OR PROPRIETORS FOR THE TIME BEING OF ANY LOT FORMING PART OF THE LOT TO BE BURDENED MUST NOT, WITHOUT THE PERMISSION OF THE RESPONSIBLE AUTHORITY, CONSTRUCT OR PERMIT TO BE CONSTRUCTED:

- A) ANY DWELLING OTHER THAN THAT IN ACCORDANCE WITH MCP No. AA8877
- B) ANY BUILDING ON A LOT UNLESS THE PLANS FOR SUCH A BUILDING ARE ENDORSED AS BEING IN ACCORDANCE WITH THE MERIDIAN ESTATE DESIGN GUIDELINES PRIOR TO THE ISSUE OF A BUILDING PERMIT.
- C) ANY DWELLING OR COMMERCIAL BUILDING UNLESS THE BUILDING OR DWELLING INCORPORATES DUAL PLUMBING FOR THE USE OF RECYCLED WATER IN TOILET FLUSHING AND GARDEN WATERING SHOULD THE SAID SERVICE BECOME AVAILABLE.

### **EXPIRY DATE**

THESE RESTRICTIONS WILL CEASE TO AFFECT ANY OF THE BURDENED LOTS TEN (10) YEARS AFTER THE DATE OF REGISTRATION OF THIS PLAN.

SURVEYORS REF 1801767/45 ORIGINAL SHEET SIZE: A3

SHEET 5

Digitally signed by: James Arthur Wiggins, Licensed Surveyor, Surveyor's Plan Version (3), 21/11/2022, SPEAR Ref: S196098T