PLAN OF SUBDIVISION PS902140F EDITION 1 Council Name: Casey City Council **LOCATION OF LAND** SPEAR Reference Number: S188835S **PARISH: CRANBOURNE TOWNSHIP: SECTION: CROWN PORTION:** 58 (PT) TITLE REFERENCE: VOL. FOL. **LAST PLAN REFERENCE:** PS902139P (LOT H) **POSTAL ADDRESS: 1450S POUND ROAD** (at time of subdivision) **CLYDE NORTH 3978** MGA CO-ORDINATES: E: 356 160 ZONE: 55 (of approx centre of land N: 5 781 170 **GDA 2020** in plan) **VESTING OF ROADS AND/OR RESERVES NOTATIONS IDENTIFIER** COUNCIL/BODY/PERSON LOTS 1 - 3900 (BOTH INCLUSIVE) HAVE BEEN OMITTED FROM THIS PLAN. ROAD R1 CASEY CITY COUNCIL FOR RESTRICTION A AFFECTING LOTS 3901 TO 3943 (BOTH INCLUSIVE) SEE **RESERVE No.1** AUSNET ELECTRICITY SERVICES PTY LTD SHEET 5. FOR RESTRICTION B AFFECTING LOTS 3923 TO 3936 (BOTH INCLUSIVE), 3938, 3940 TO 3943 (BOTH INCLUSIVE) SEE SHEET 5. **OTHER PURPOSE OF PLAN: NOTATIONS** TO REMOVE THAT PART OF SEWERAGE EASEMENT CREATED AS E-11 ON PS902139P CONTAINED WITHIN KHILLARI CIRCUIT ON THIS PLAN. **DEPTH LIMITATION: DOES NOT APPLY GROUNDS FOR REMOVAL OF EASEMENT:** This is a SPEAR plan. AGREEMENT FROM ALL INTERESTED PARTIES **STAGING:** (SECTION 6(1)K SUBDIVISION ACT 1988) This is not a staged subdivision. Planning Permit No. PA21-0174 **SURVEY:** This plan is based on survey. This survey has been connected to permanent marks No(s). 77, 289, 290, 291, DVA69/86 & DVA69/91 in Proclaimed Survey Area No. 71 Estate: Meridian Phase No.: 39 No. of Lots: 43 + Lot L PHASE AREA: 2.661ha **EASEMENT INFORMATION** LEGEND: A - Appurtenant Easement E - Encumbering Easement or Condition in Crown Grant in the Nature of an Easement R - Encumbering Easement (Road)

Easement Reference	Purpose	Width (Metres)	Origin	Land B	Land Benefited/In Favour Of	
E-1	DRAINAGE	3	PS848726W	CA	CASEY CITY COUNCIL	
E-1	SEWERAGE	3	PS848726W	SOUTH EA	SOUTH EAST WATER CORPORATION	
E-3, E-4	DRAINAGE	SEE DIAG.	PS902139P	CASEY CITY COUNCIL		
E-3, E-11	SEWERAGE	SEE DIAG.	PS902139P	SOUTH EAST WATER CORPORATION		
E-6	DRAINAGE	3	PS902136V	CASEY CITY COUNCIL		
E-6, E-7	SEWERAGE	SEE DIAG.	PS902136V	SOUTH EAST WATER CORPORATION		
E-8, E-10	DRAINAGE	SEE DIAG.	THIS PLAN	CASEY CITY COUNCIL		
E-9, E-10	SEWERAGE	SEE DIAG.	THIS PLAN	SOUTH EAST WATER CORPORATION		
7/	SURVEYORS FILE REF: 1801767/39		REF: 1801767/39	ORIGINAL SHEET	SHEET 1 OF 5	



Beveridge Williams development & environment consultants

Melbourne ph: 03 9524 8888

www.beveridgewilliams.com.au

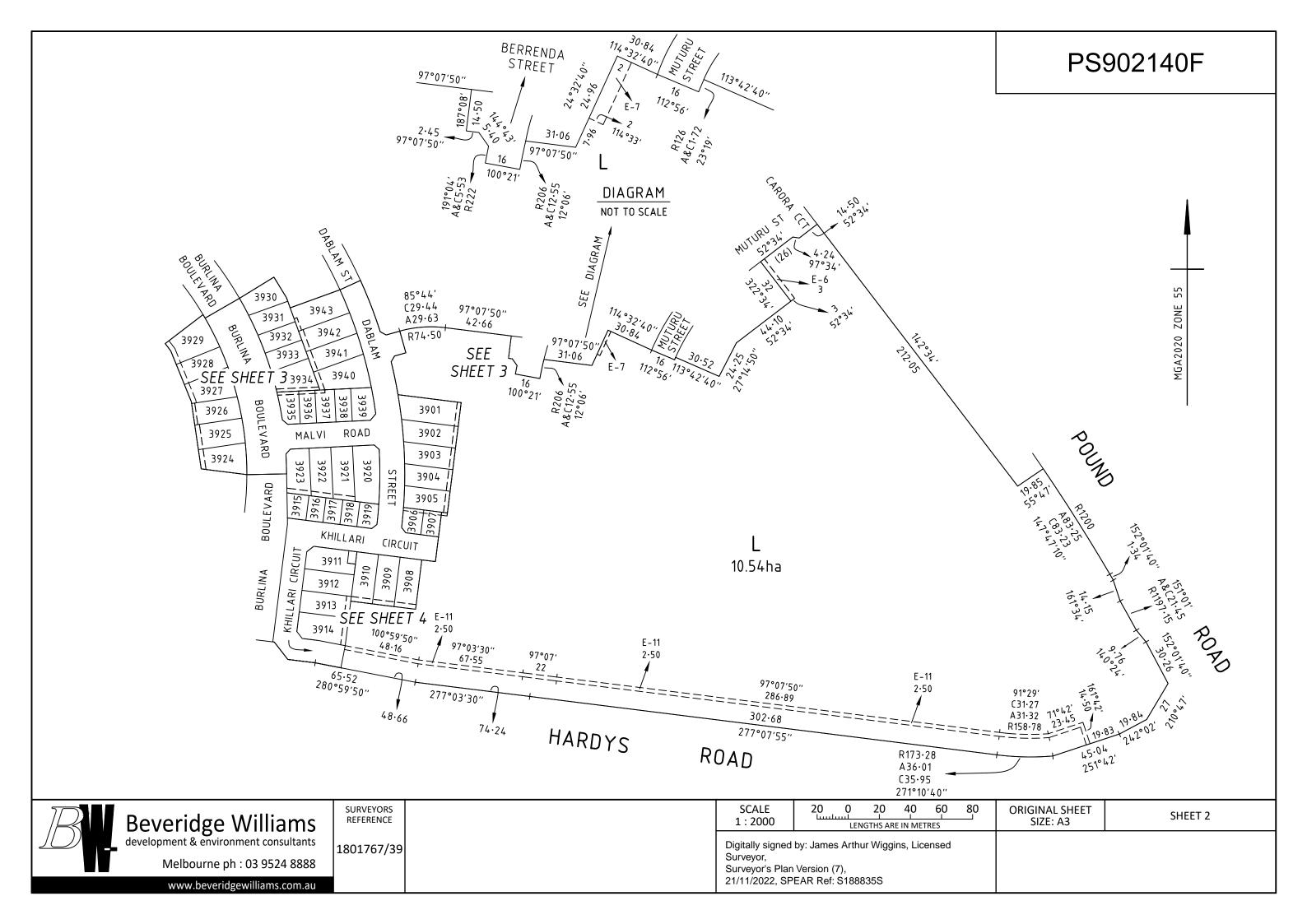
SURVEYORS FILE REF: 1801767/39 1801767-39-PS-V7.DWG

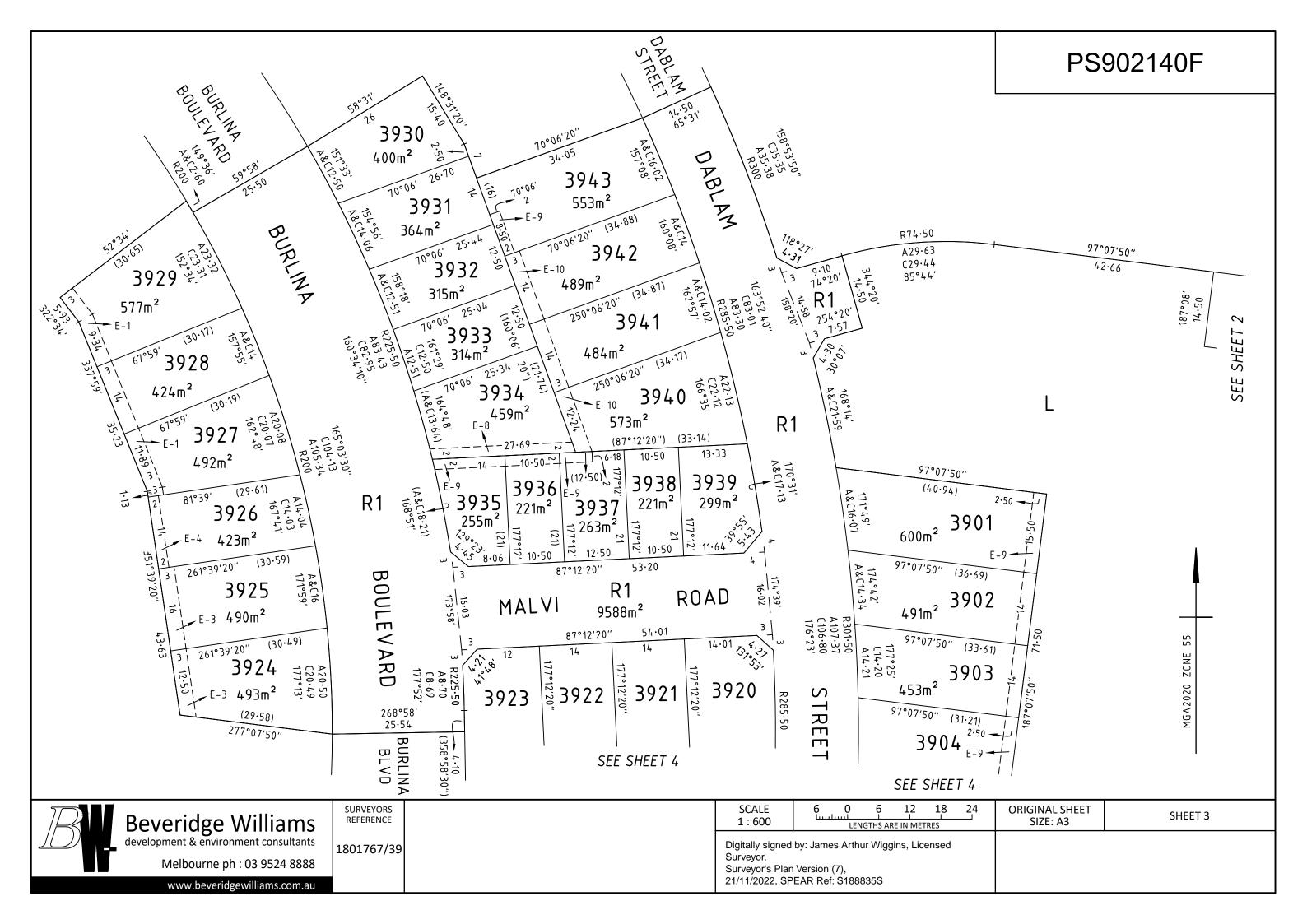
Digitally signed by: James Arthur Wiggins, Licensed

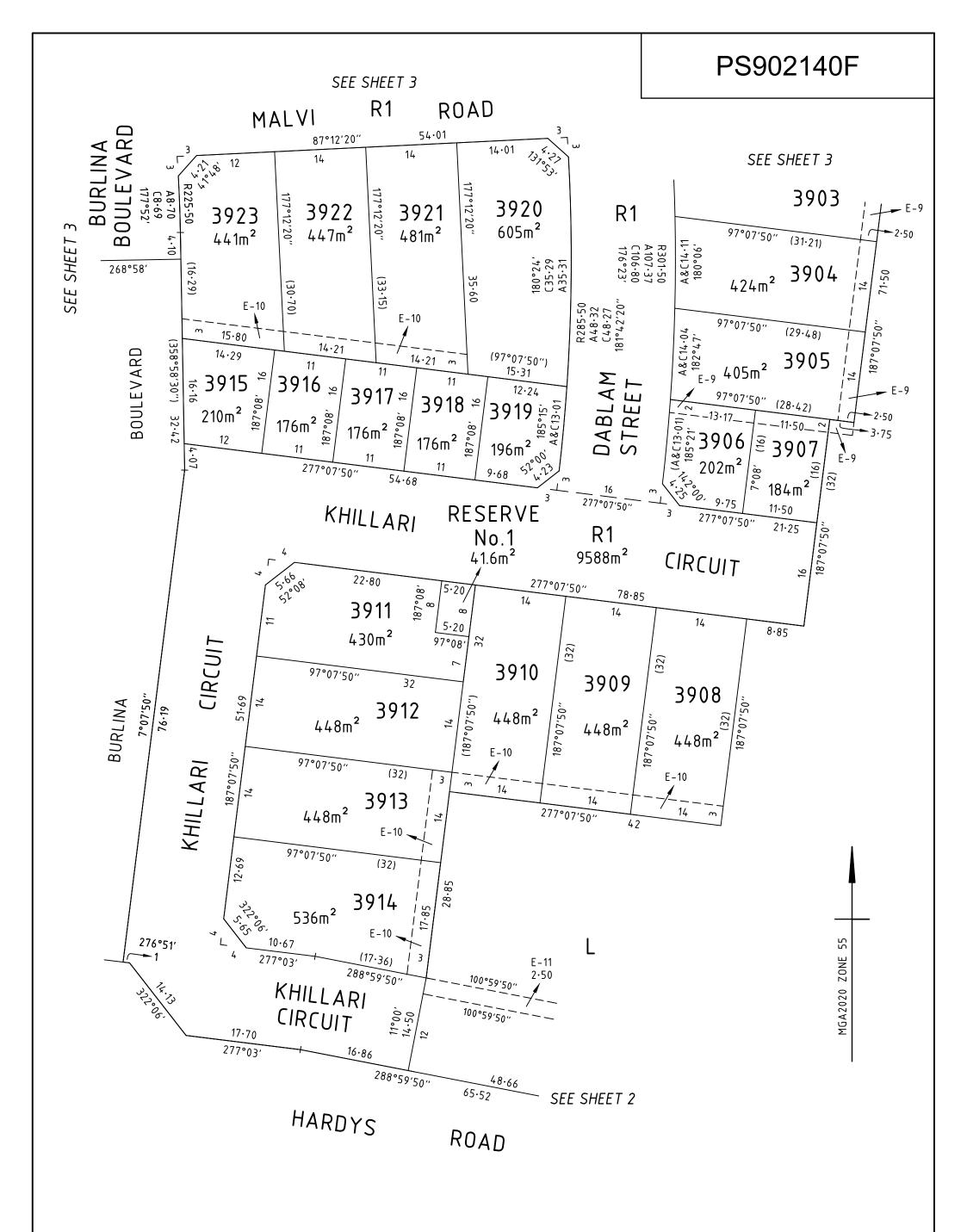
Surveyor's Plan Version (7), 21/11/2022, SPEAR Ref: S188835S

SIZE: A3

SHEET 1 OF 5









SURVEYORS REF 1801767/39 SCALE 1 : 500 6 0 5 10 15 2 LENGTHS ARE IN METRES ORIGINAL SHEET SIZE: A3

SHEET 4

PS902140F

CREATION OF RESTRICTION 'A'

THE REGISTERED PROPRIETORS OF THE BURDENED LAND COVENANT WITH THE REGISTERED PROPRIETORS OF THE BENEFITED LAND AS SET OUT IN THE RESTRICTION WITH THE INTENT THAT THE BURDEN OF THE RESTRICTION RUNS WITH AND BINDS THE BURDENED LAND AND THE BENEFIT OF THE RESTRICTION IS ANNEXED TO AND RUNS WITH THE BENEFITED LAND.

LAND TO BE BURDENED: LOTS 3901 TO 3943 (BOTH INCLUSIVE)

LAND TO BE BENEFITED: LOTS 3901 TO 3943 (BOTH INCLUSIVE)

DESCRIPTION OF RESTRICTION

THE REGISTERED PROPRIETOR OR PROPRIETORS FOR THE TIME BEING OF ANY LOT FORMING PART OF THE LOT TO BE BURDENED MUST NOT, WITHOUT THE PERMISSION OF THE RESPONSIBLE AUTHORITY, CONSTRUCT OR PERMIT TO BE CONSTRUCTED:

- A) ANY DWELLING OTHER THAN THAT IN ACCORDANCE WITH MCP No. AA8872
- B) ANY BUILDING ON A LOT UNLESS THE PLANS FOR SUCH A BUILDING ARE ENDORSED AS BEING IN ACCORDANCE WITH THE MERIDIAN ESTATE DESIGN GUIDELINES PRIOR TO THE ISSUE OF A BUILDING PERMIT.
- C) ANY DWELLING OR COMMERCIAL BUILDING UNLESS THE BUILDING OR DWELLING INCORPORATES DUAL PLUMBING FOR THE USE OF RECYCLED WATER IN TOILET FLUSHING AND GARDEN WATERING SHOULD THE SAID SERVICE BECOME AVAILABLE.

EXPIRY DATE

THESE RESTRICTIONS WILL CEASE TO AFFECT ANY OF THE BURDENED LOTS TEN (10) YEARS AFTER THE DATE OF REGISTRATION OF THIS PLAN.

CREATION OF RESTRICTION 'B'

THE REGISTERED PROPRIETORS OF THE BURDENED LAND COVENANT WITH THE REGISTERED PROPRIETORS OF THE BENEFITED LAND AS SET OUT IN THE RESTRICTION WITH THE INTENT THAT THE BURDEN OF THE RESTRICTION RUNS WITH AND BINDS THE BURDENED LAND AND THE BENEFIT OF THE RESTRICTION IS ANNEXED TO AND RUNS WITH THE BENEFITED LAND.

LAND TO BE BURDENED: LOTS 3923 TO 3936 (BOTH INCLUSIVE), LOT 3938, AND LOTS 3940 TO 3943 (BOTH INCLUSIVE) LAND TO BE BENEFITED: LOTS 3901 TO 3943 (BOTH INCLUSIVE)

DESCRIPTION OF RESTRICTION

EXCEPT WITH THE WRITTEN CONSENT OF BROWN PROPERTY GROUP AND IN ALL OTHER INSTANCES THE WRITTEN CONSENT OF EACH AND EVERY REGISTERED PROPRIETOR OF A BENEFITING LOT ON THE PLAN OF SUBDIVISION THE REGISTERED PROPRIETOR OR PROPRIETORS FOR THE TIME BEING OF ANY BURDENED LOT ON THE PLAN OF SUBDIVISION SHALL NOT:

DOUBLE STOREY CONSTRUCTION

1) BUILD OR ALLOW TO BE BUILT ON THE LOT A DWELLING UNLESS IT HAS TWO (2) STOREYS.

EXPIRY DATE

THIS RESTRICTION SHALL CEASE TO HAVE EFFECT ON ANY OF THE BURDENED LOTS TEN (10) YEARS AFTER THE DATE OF REGISTRATION OF THIS PLAN.

www.beveridgewilliams.com.au

SURVEYORS REF 1801767/39 ORIGINAL SHEET SIZE: A3

SHEET 5